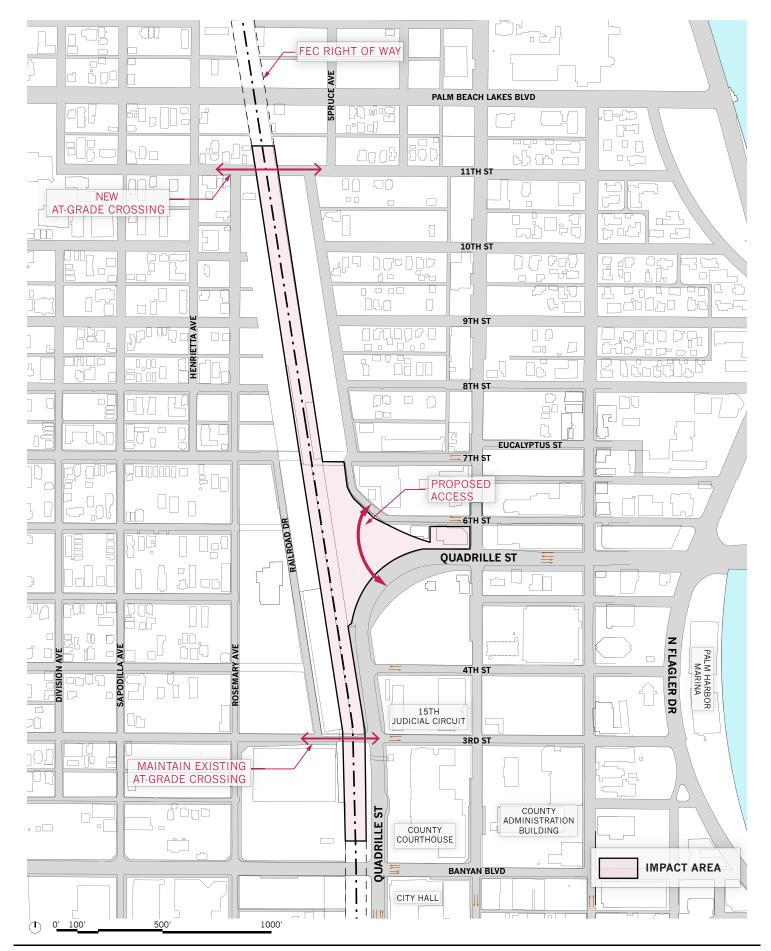
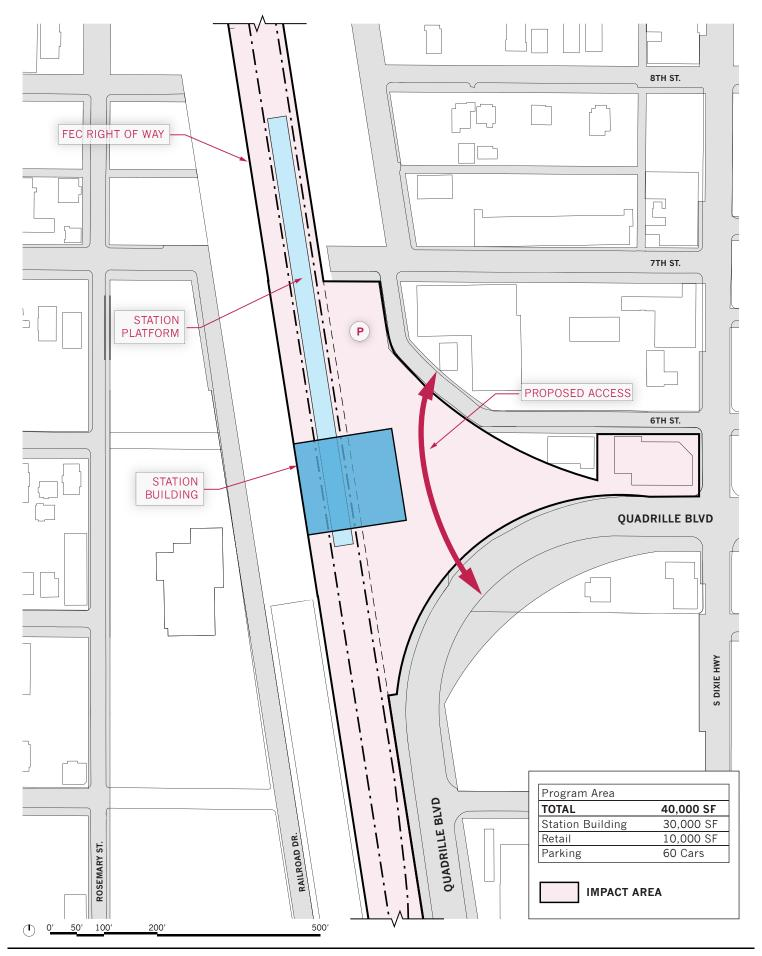
## **ALL ABOARD FLORIDA**

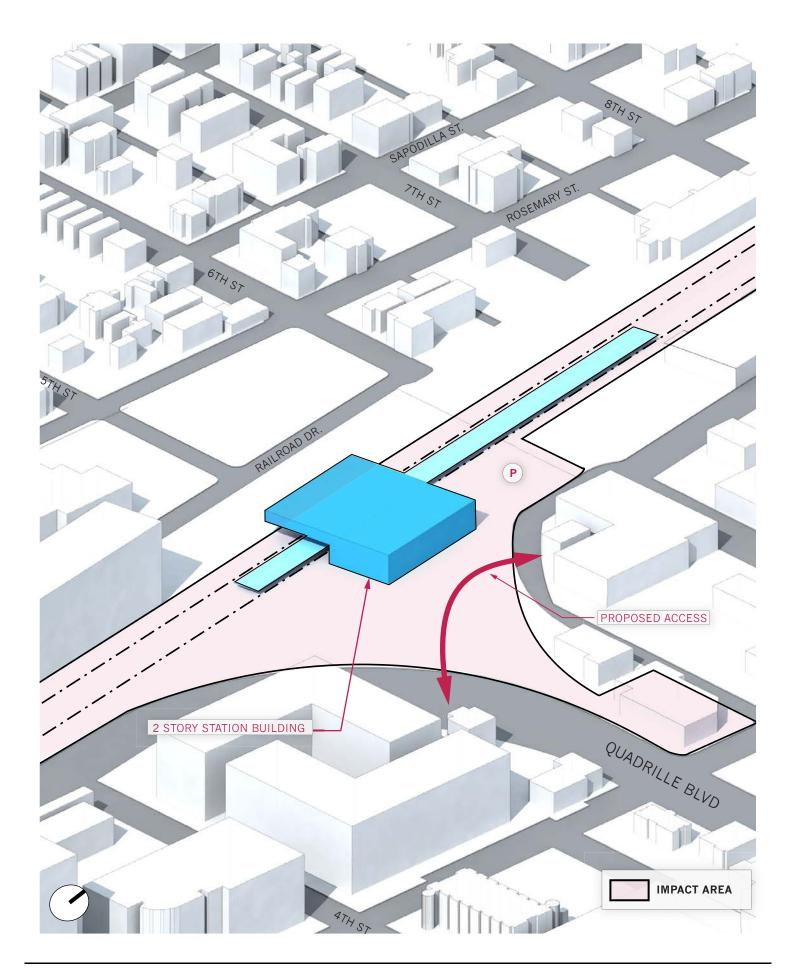
ENVIRONMENTAL ASSESSMENT SITE DIAGRAMS

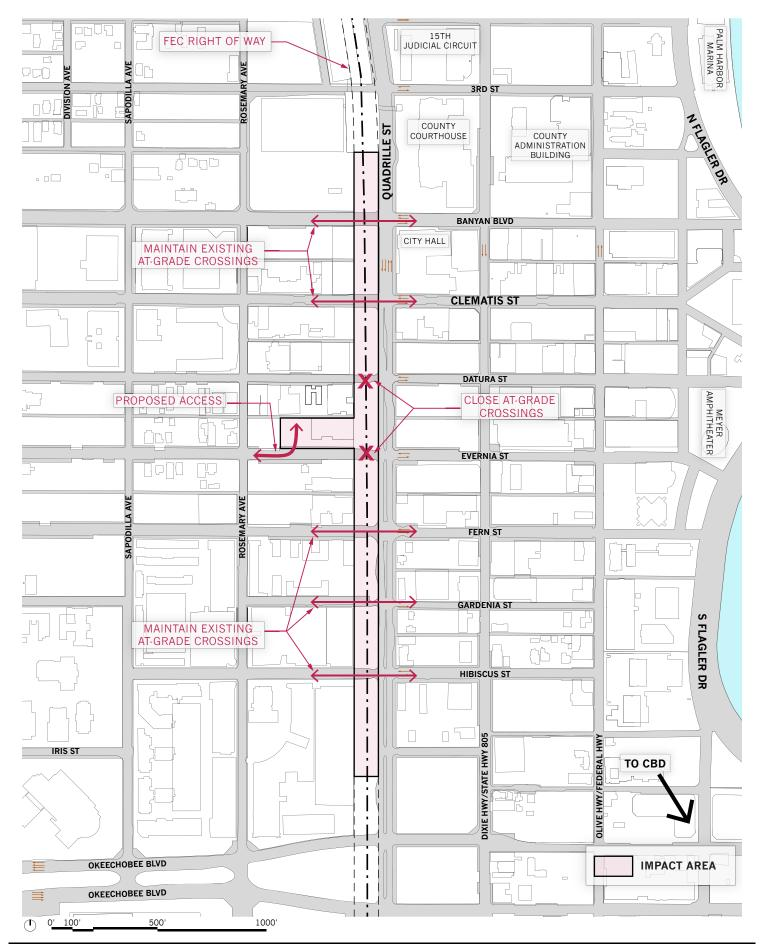
> SOM SEPTEMBER 17, 2012

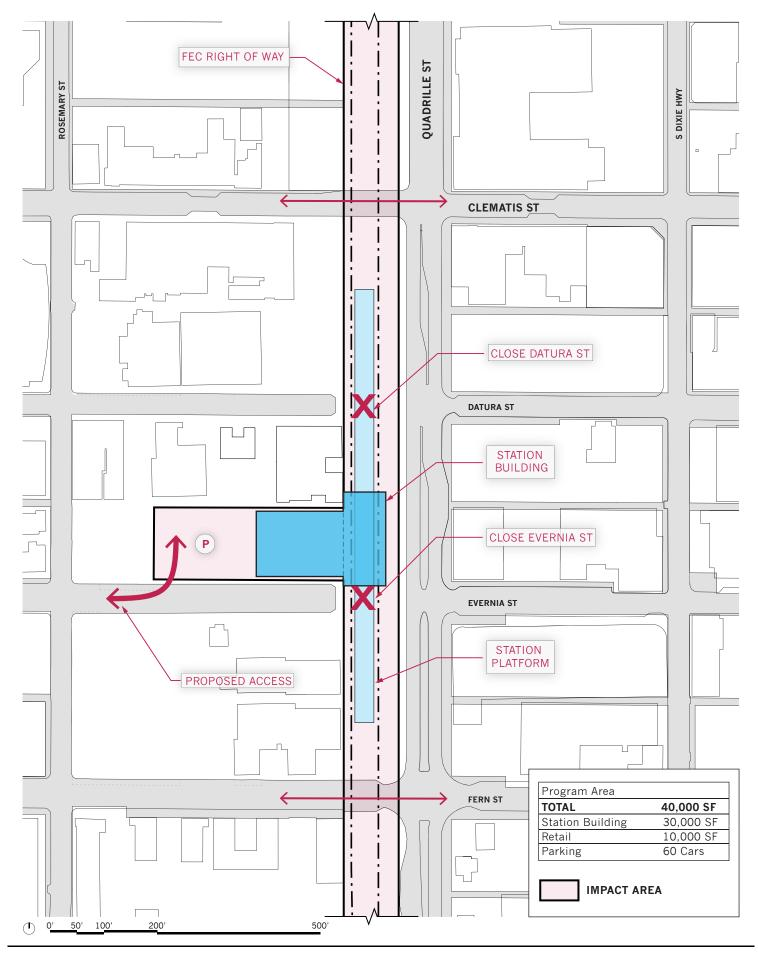


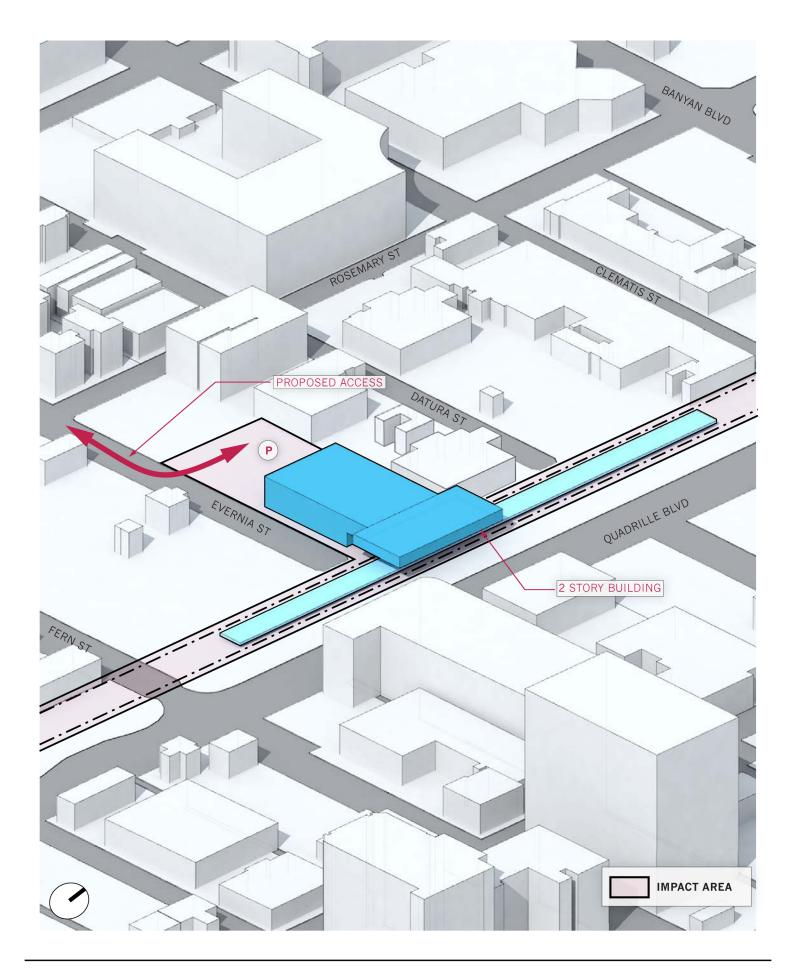
WEST PALM BEACH - NORTH SITE LOCATION PLAN

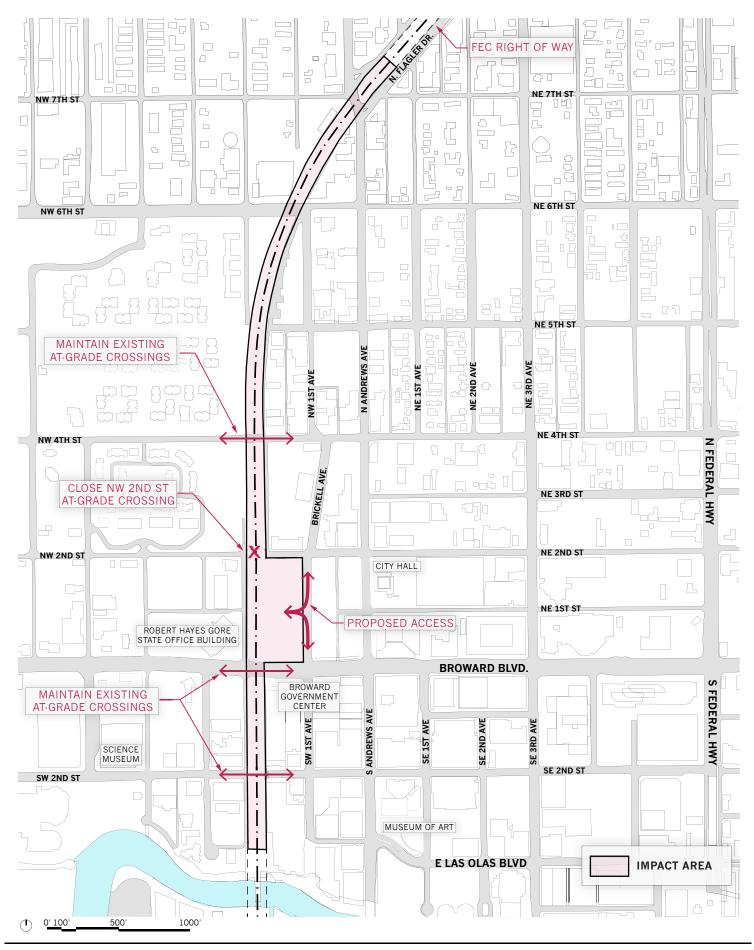


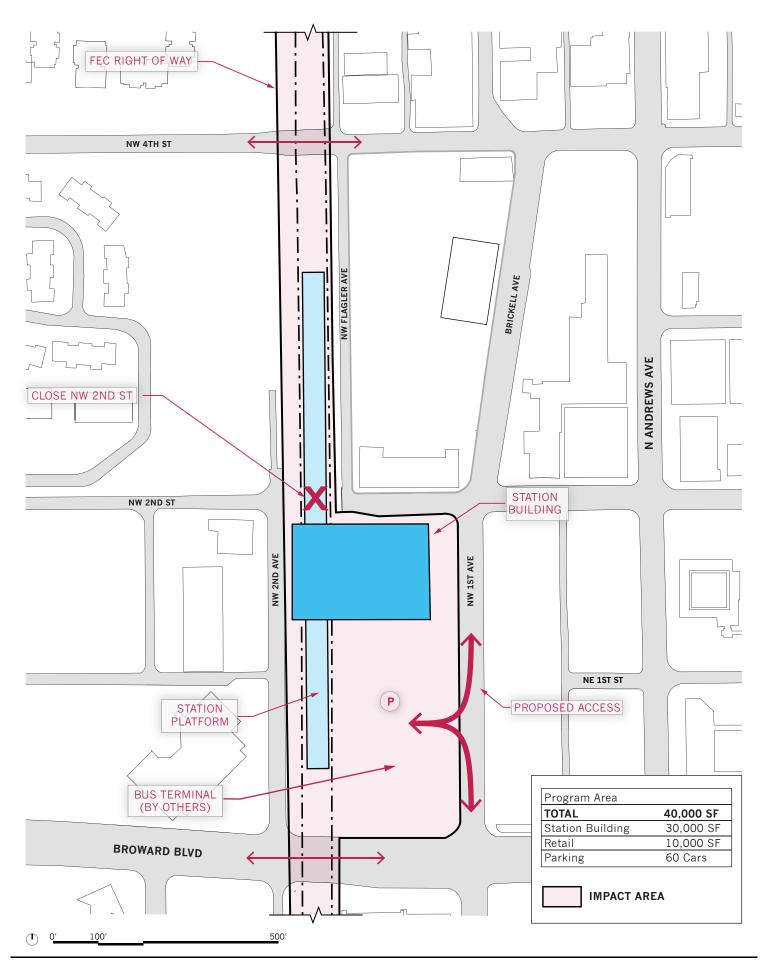


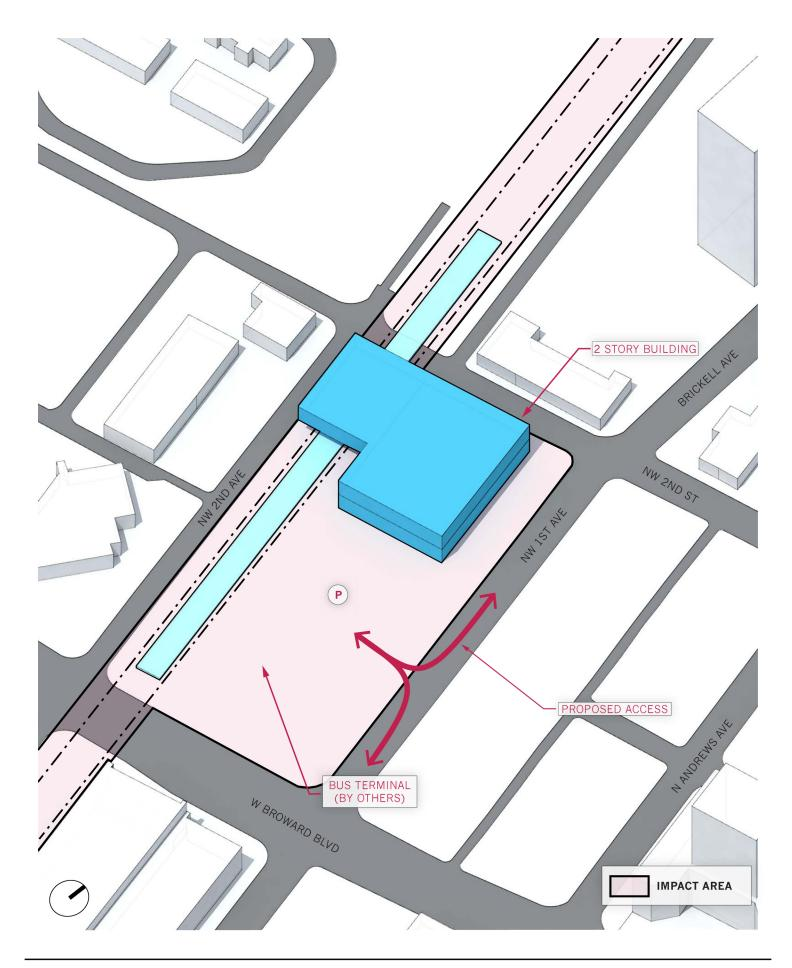




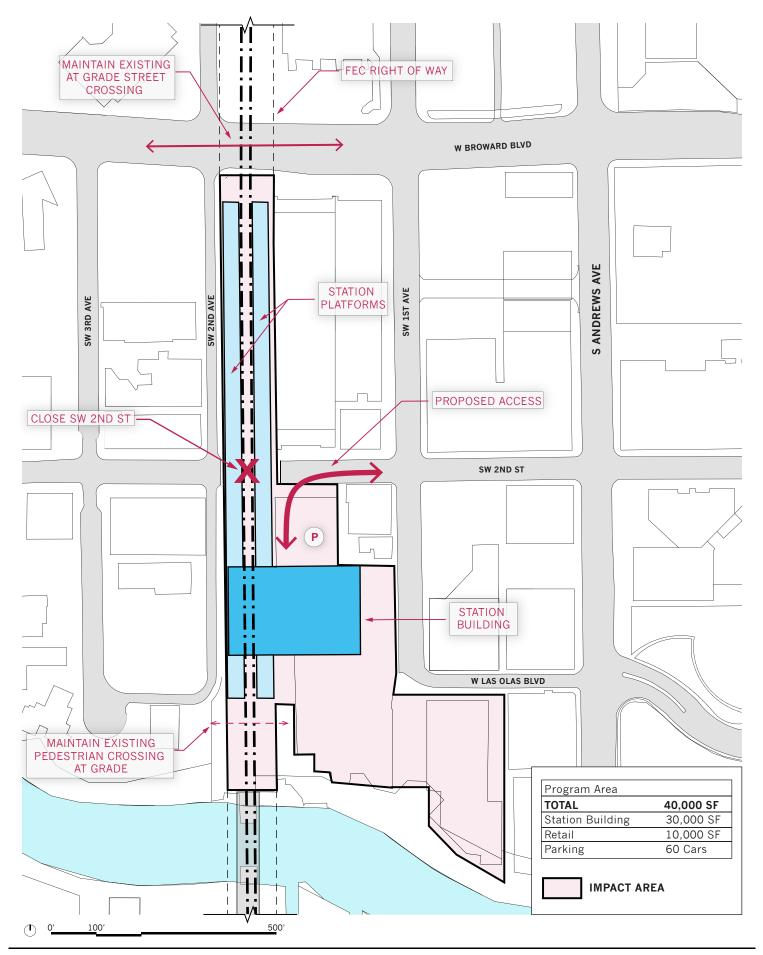


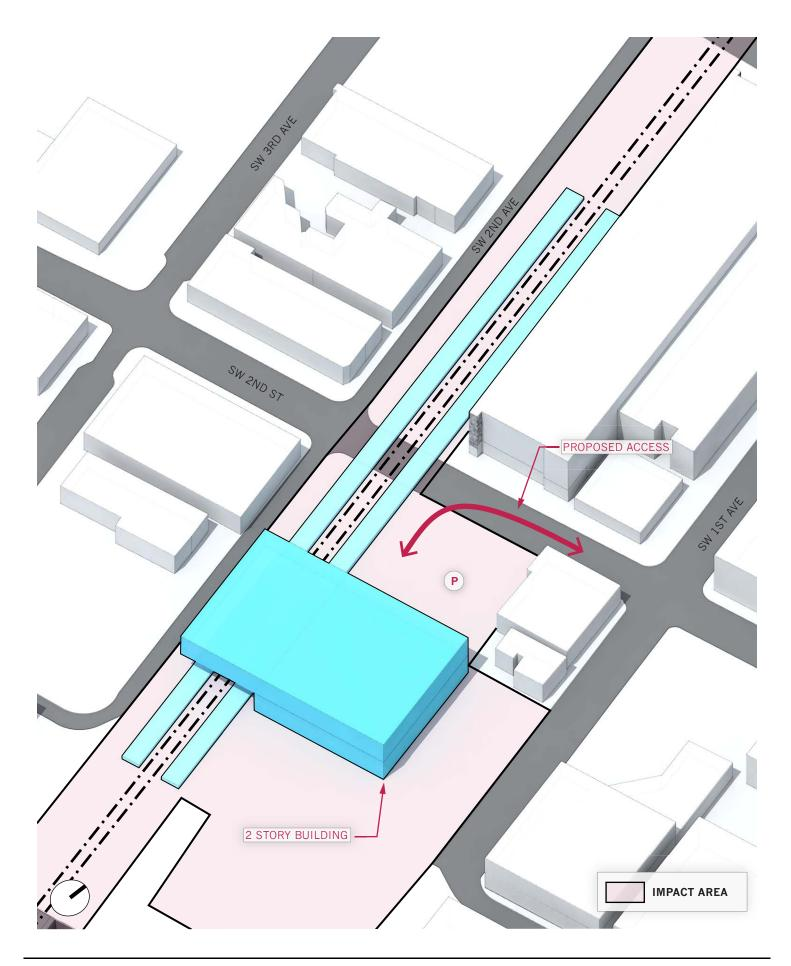


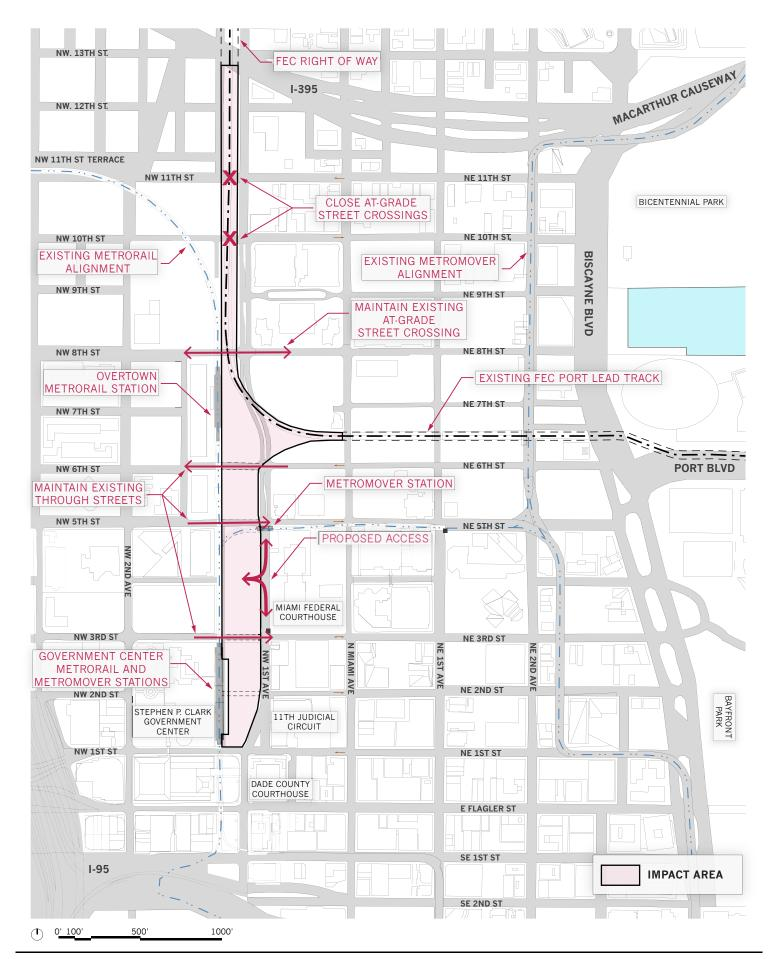


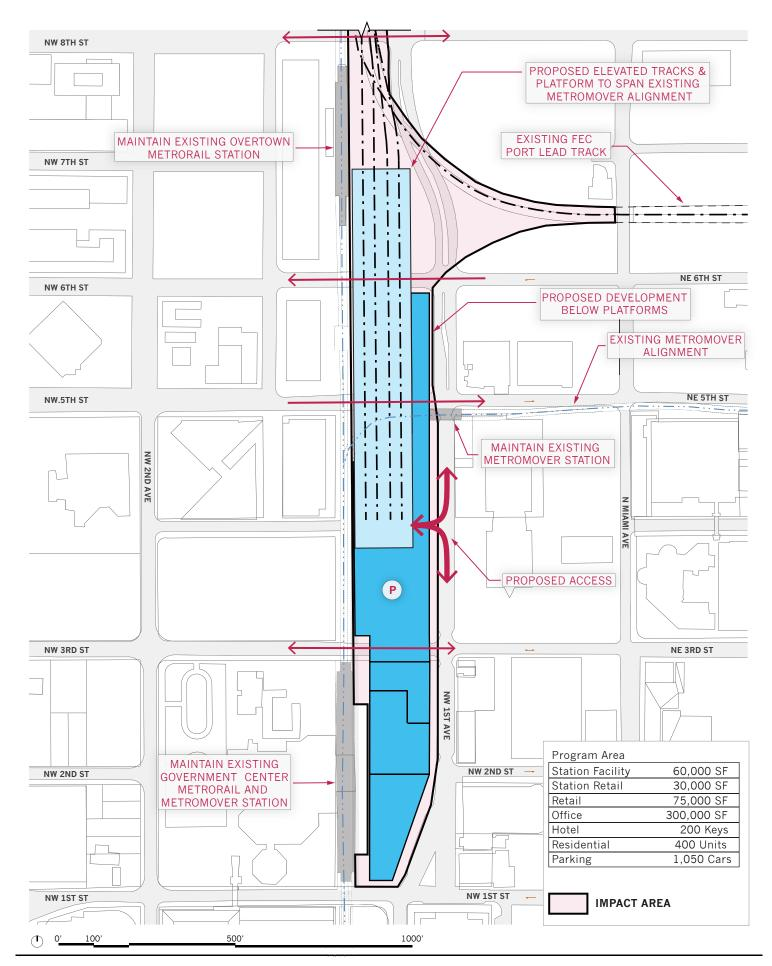


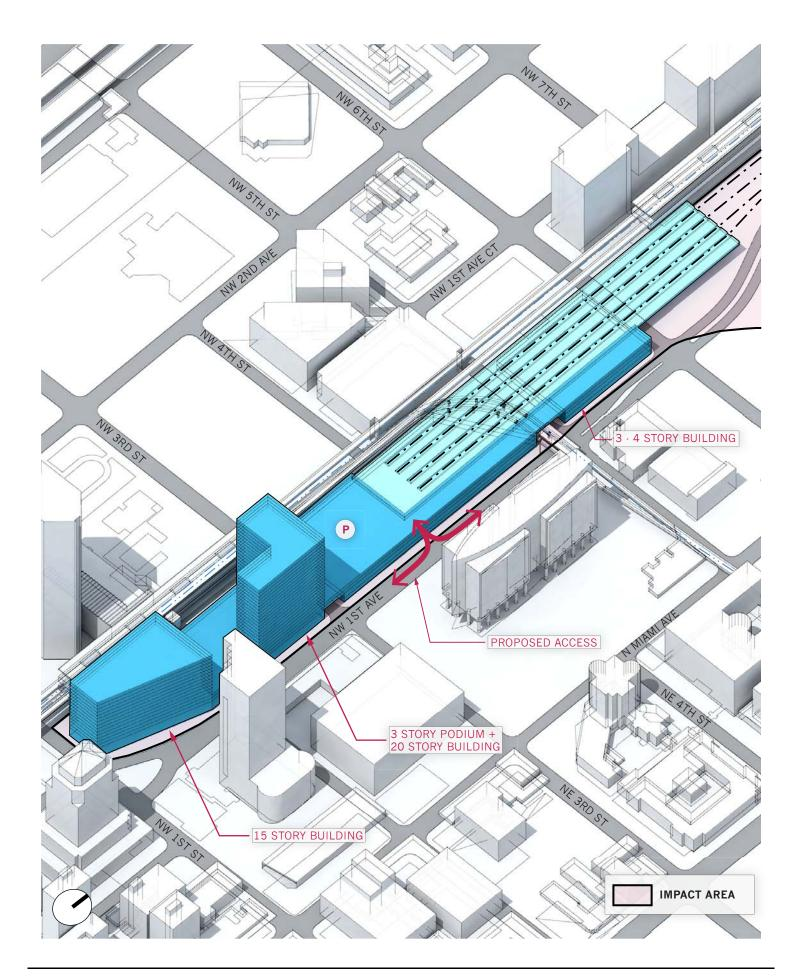


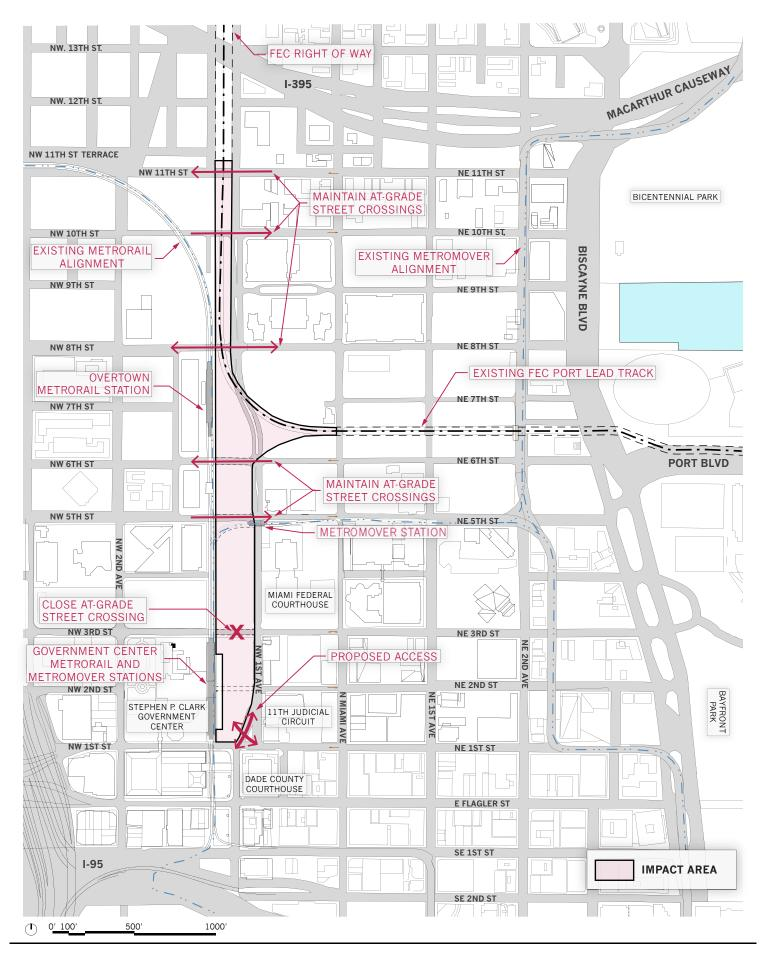


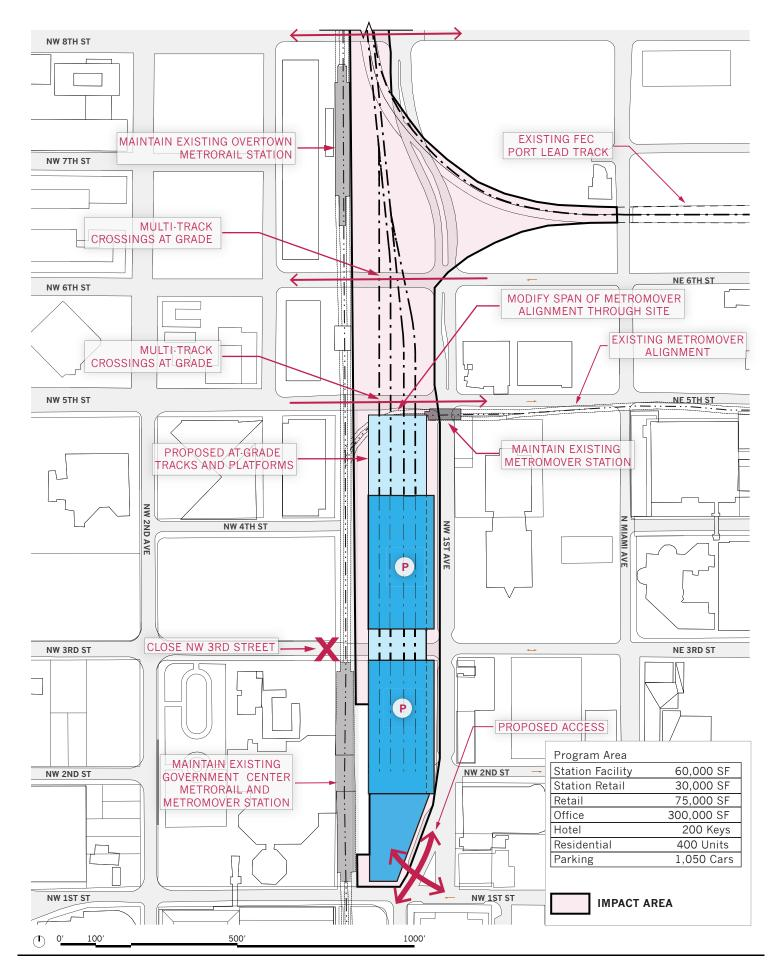


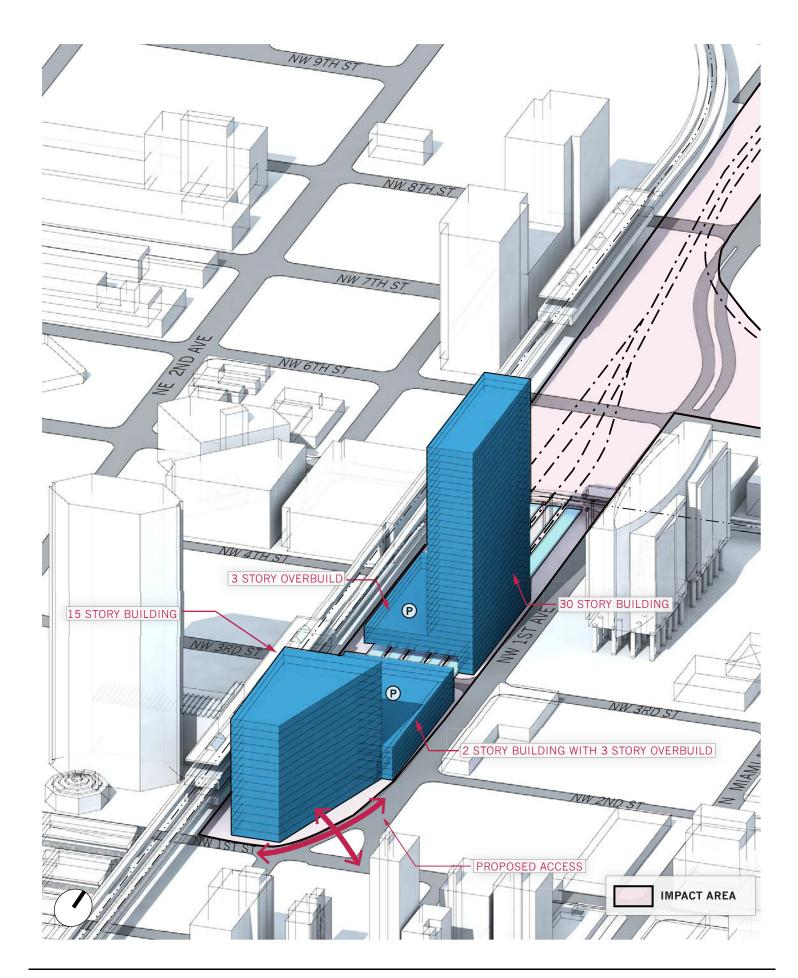


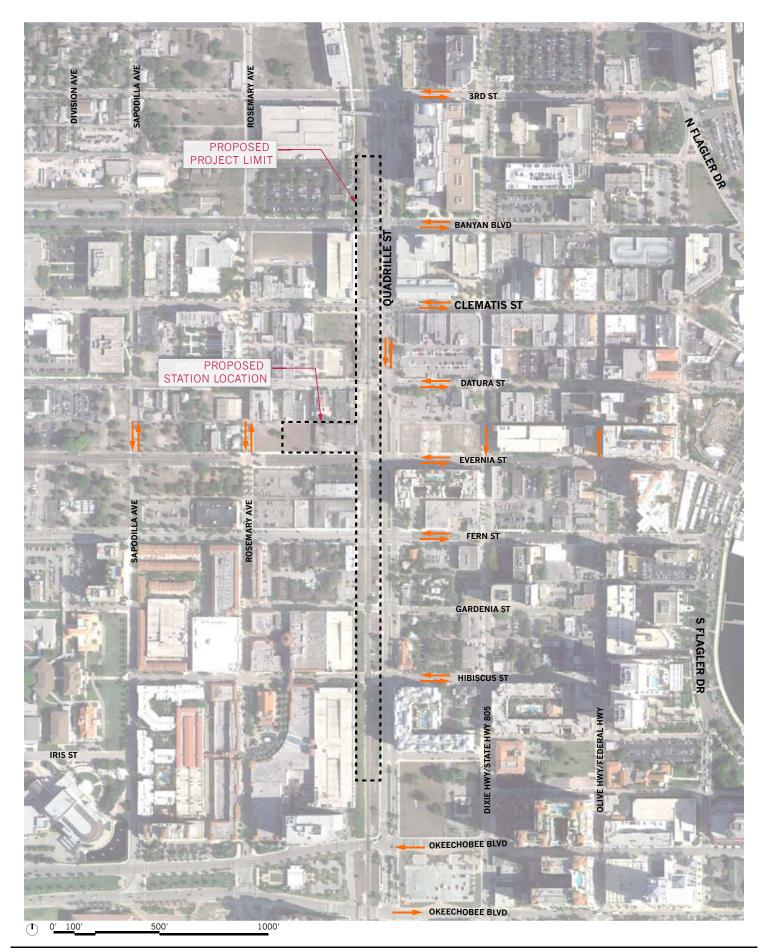


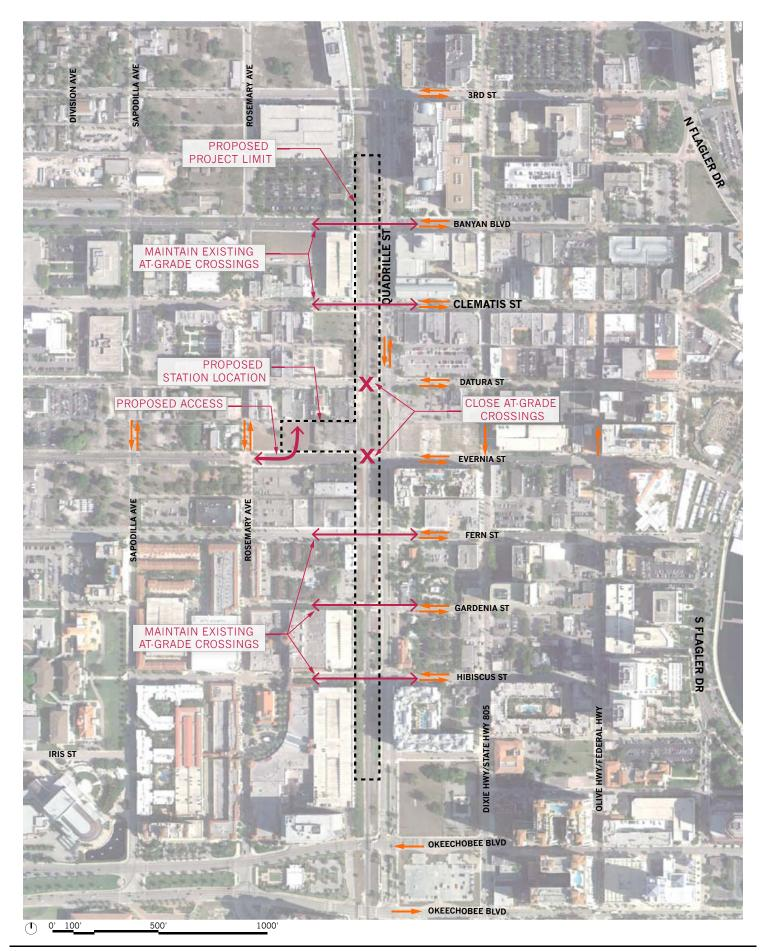




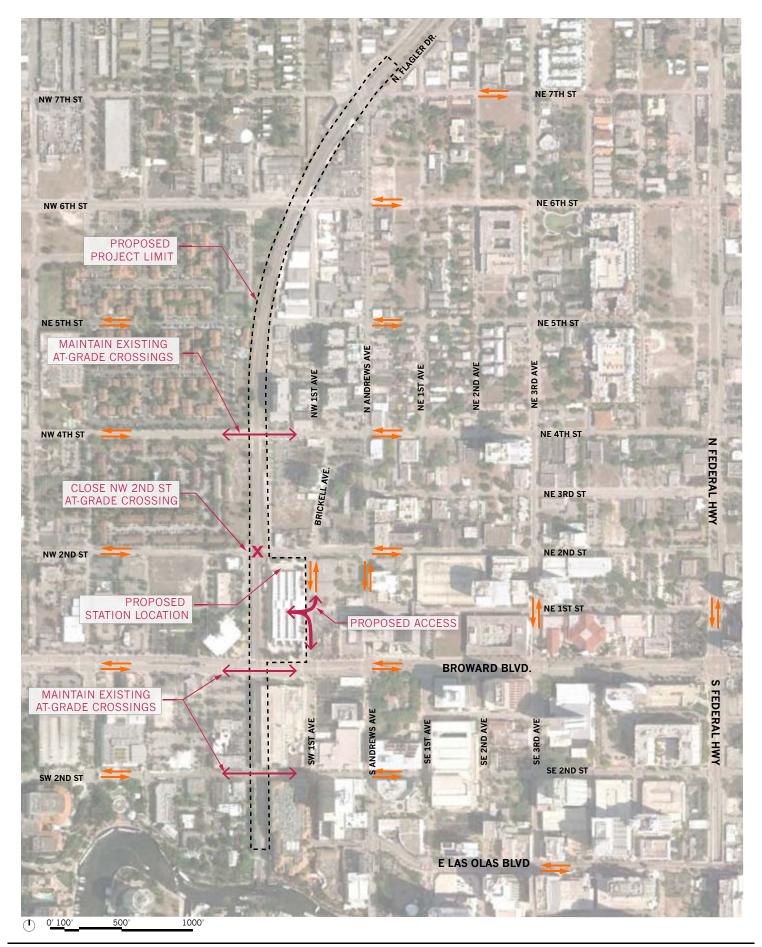


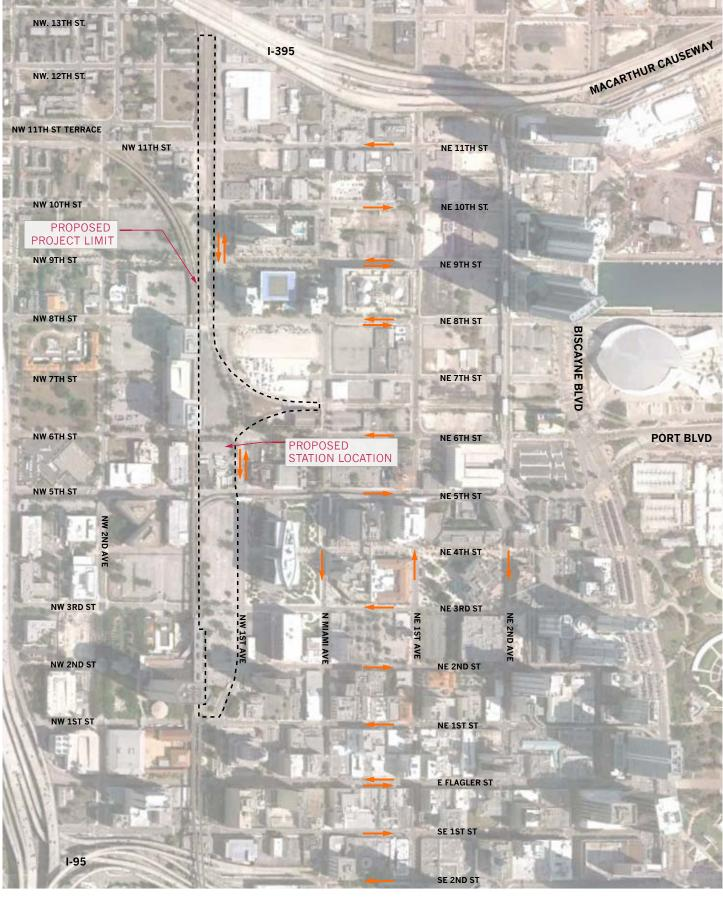




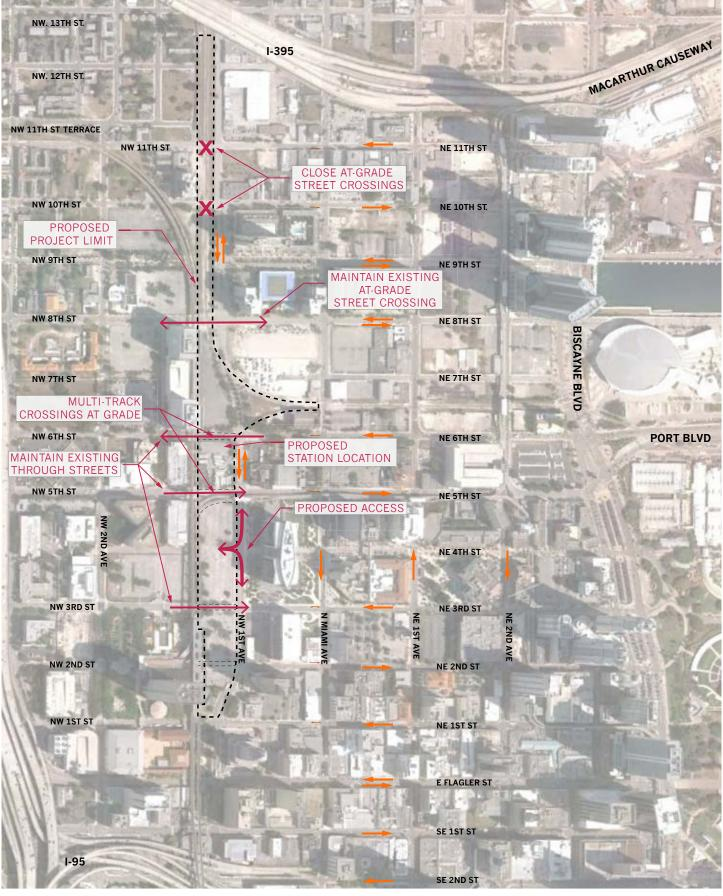








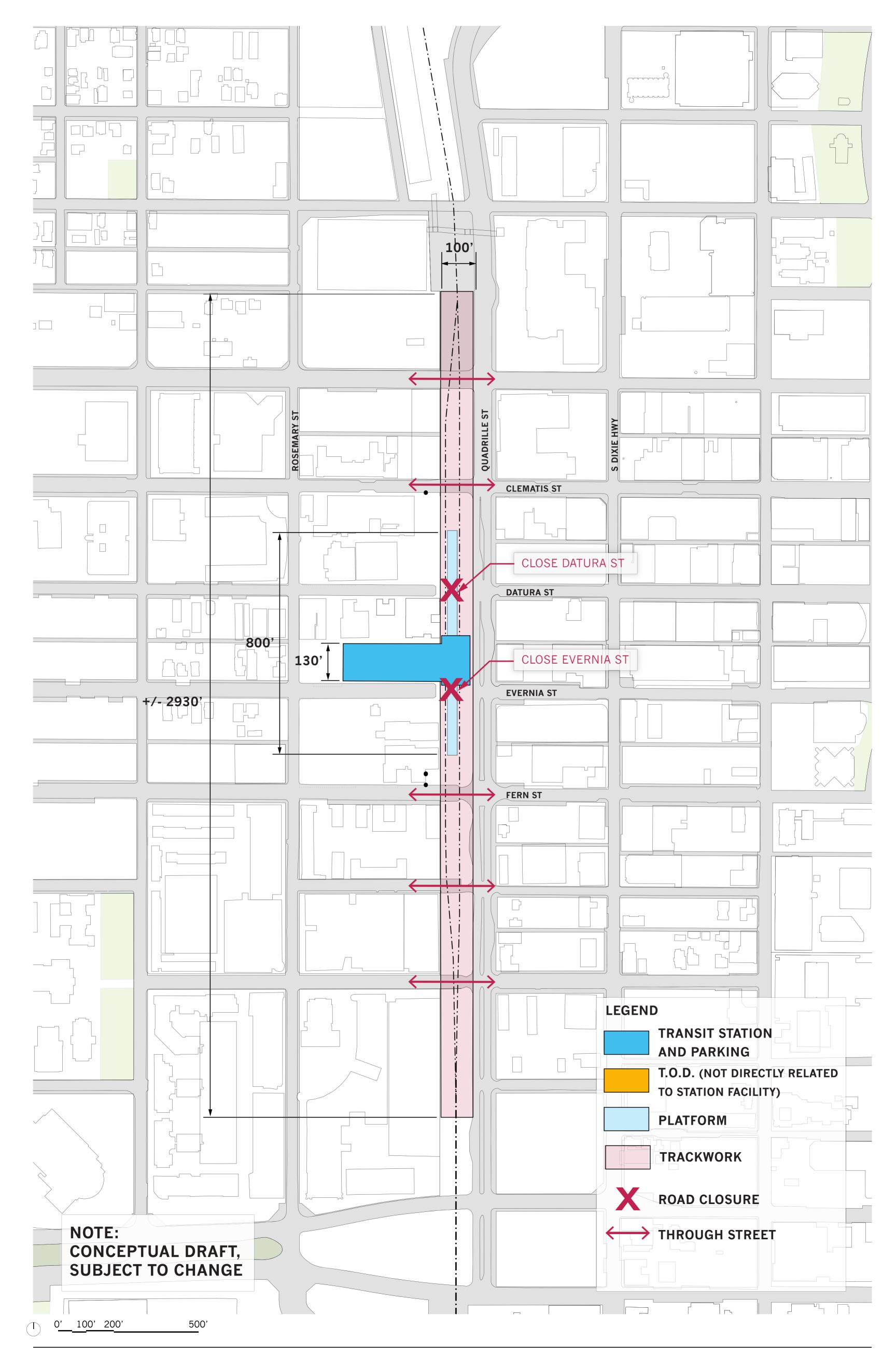
(T) 0<u>' 100' 500' 1000'</u>



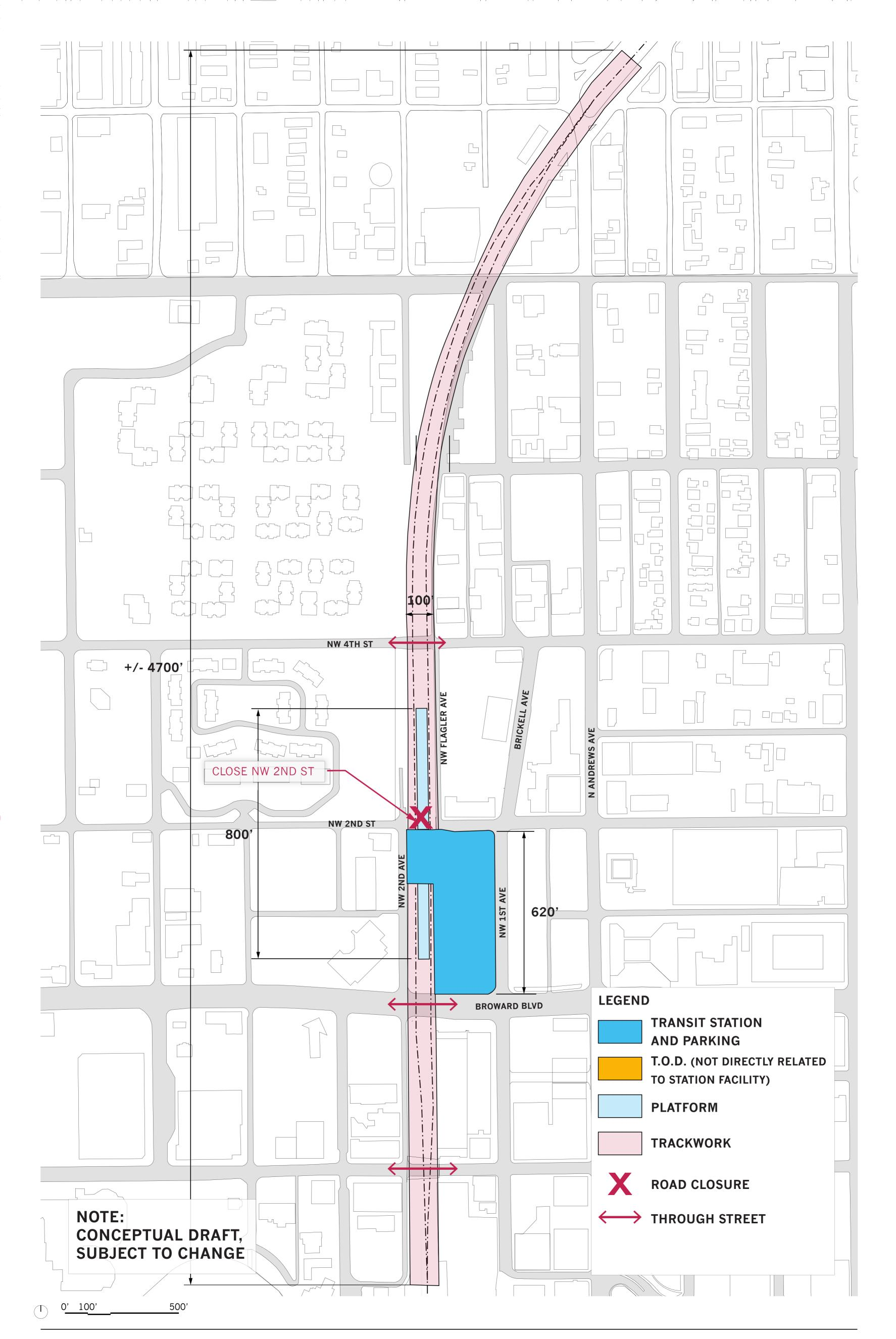
(T) 0<u>' 100' 500' 1000'</u>

## ALL ABOARD FLORIDA SHPO DIAGRAMS

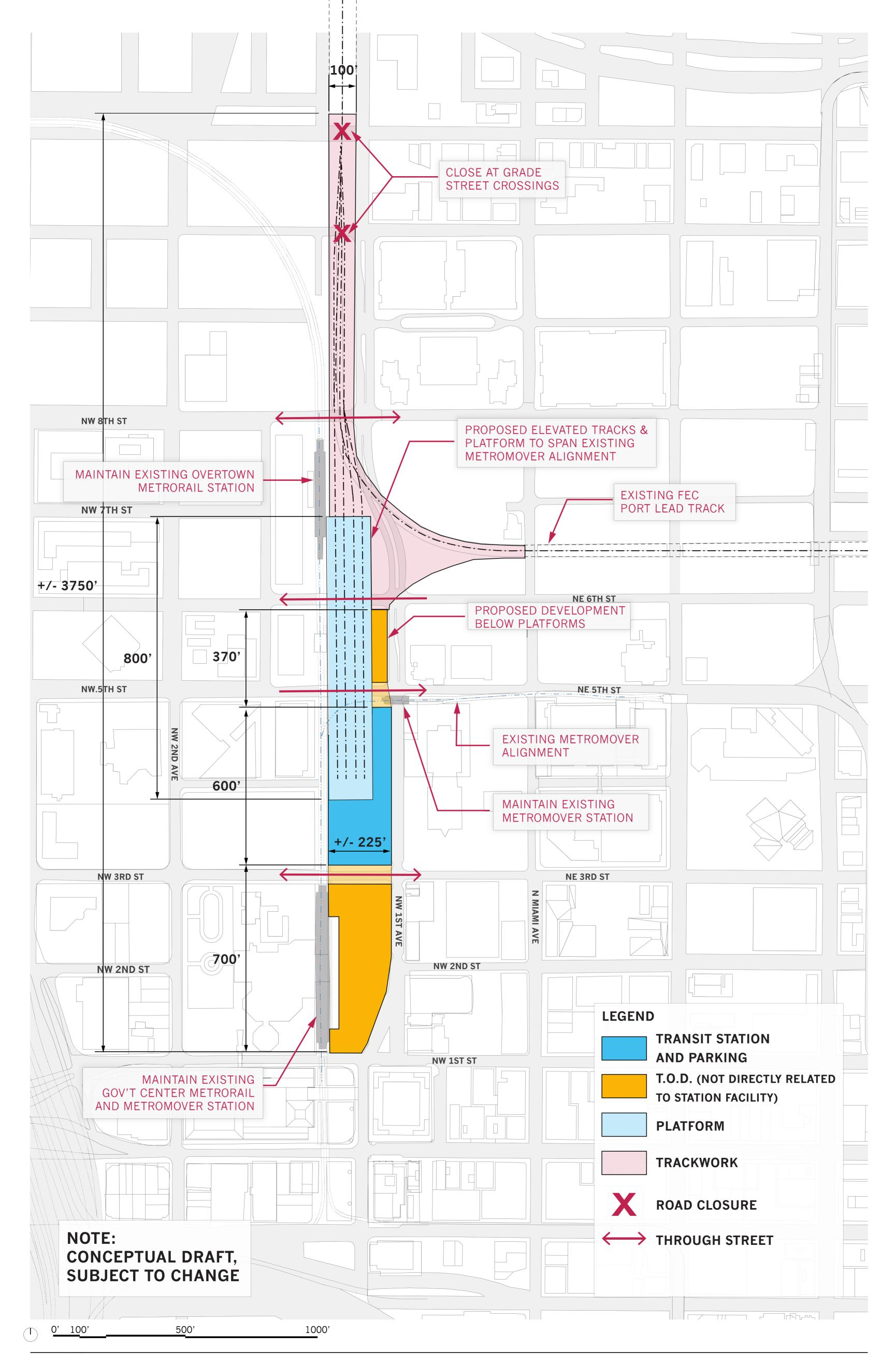




WEST PALM BEACH SITE PLAN



**FT. LAUDERDALE** SITE PLAN



MIAMI SITE PLAN